

Geographical Information System

Presentation & needs from our Customers TAG-Meeting Amsterdam, 12th Octobre 2016





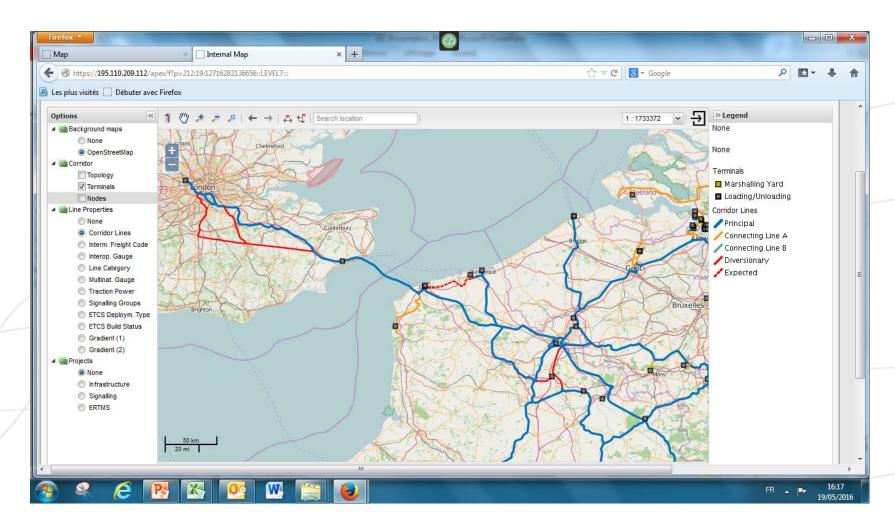
- 1. Presentation of the GIS
- 2. Presentation of RFL Portal
- 3. Roadmap further development
- 4. Customers expectations & questionnaire

1. GIS: History

- Initiative started by RFC Rhine-Alpine as part of their Customer
 Information Platform (CIP)
- Coordination and development taken over by RNE in 2015
- Technical development done by supplier 'Fichtner'
- 6 Participating RFCs working on the Roll-out: Rhine-Alpine (1),
 North Sea-Med (2), ScanMed (3), Atlantic (4), Baltic-Adriatic (5)
 & North Sea-Baltic (8)

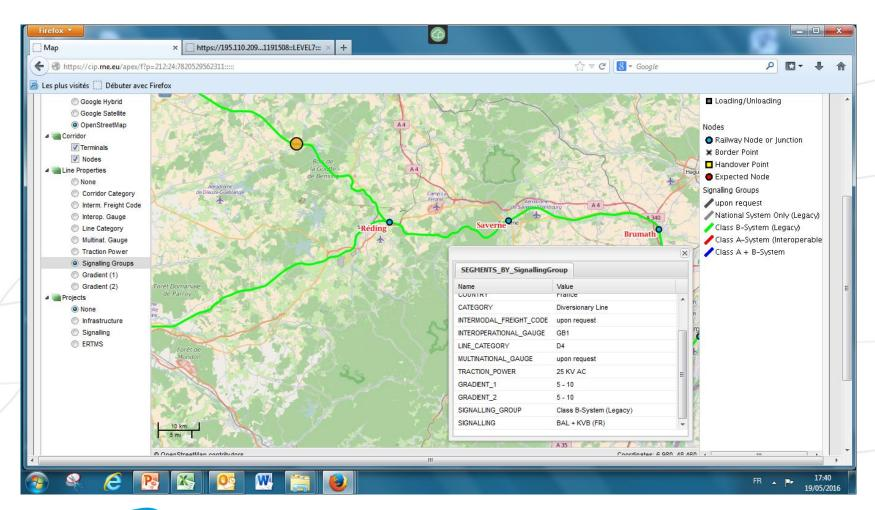


1. GIS: screenshot of an overview



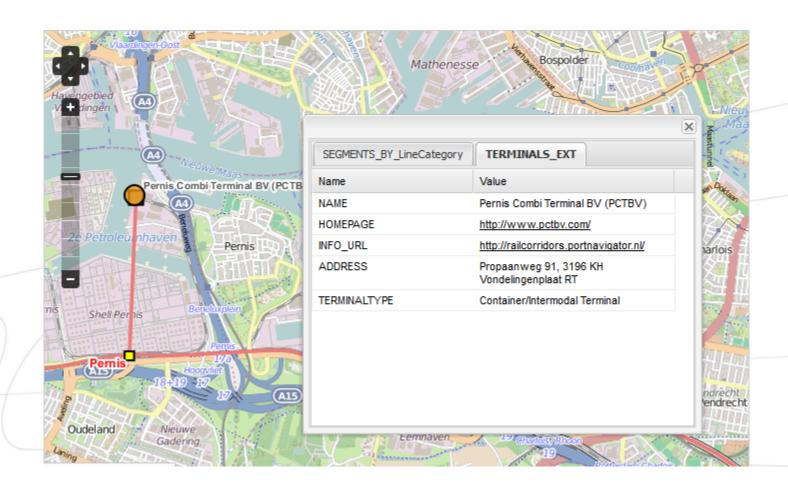


1. GIS: screenshots of a detail





1. GIS: screenshots of terminal information





1. GIS: Information present in the system

- Terminal Name
- Terminal website
- Terminal Address
- Terminal Type

<u>Important remark</u>: Data input is done by the Corridor, based on the supplied information of the terminals



- 1. Presentation of the GIS
- 2. Presentation of RFL Portal
- 3. Roadmap further development
- 4. Customers expectations & questionnaire

2. Rail Freight Locations - Portal

- Accessible via following link: http://www.railfreightlocations.eu/
- Short presentation by UIRR





- 1. Presentation of the GIS
- 2. Presentation of RFL Portal
- 3. Roadmap further development
- 4. Customers expectations & questionnaire

3. Proposals roadmap long term development

- Multi-tenancy: have all the corridors on the same screen
- Integration into other RNE tools: e.g. TIS for Terminals
- Link the information of the Terminals from CIP to RFL-Portal

<u>Important rermark</u>: These are proposals of further development which have to be approved by the CCB of the CIP-platform



- 1. Presentation of the GIS
- 2. Presentation of RFL Portal
- 3. Roadmap further development
- 4. Customers expectations & questionnaire

4. Customers' expectations & Questionnaire

Open Discussion:

- Is the GIS a useful tool for you?
- Which information would you like us to add in the GIS?

Questionnaire:

- Based on your first experiences
- Remarks on GUI, performance, end-user experiences
- Suggestions for extra information to be integrated



The sole responsibility of this publication lies with the author.

The European Union is not responsible for any use that may be made of the information contained there in.

Contact

oss@rfc2.eu www.rfc-northsea-med.eu



















